

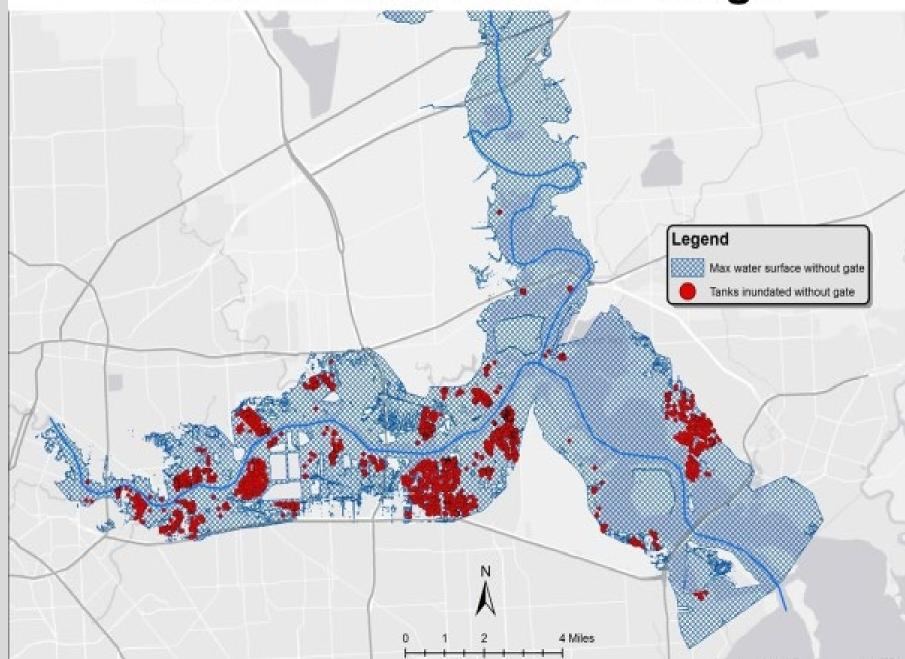
Cat 3 Storm Surge (Ike plus 15% wind speed)

Landfall San Luis Pass

- 25 Feet in Houston Ship Channel
- Smaller Than Irma and Maria

Does Not Include Climate Change

Tanks At Risk From 25' Surge



Human Risk

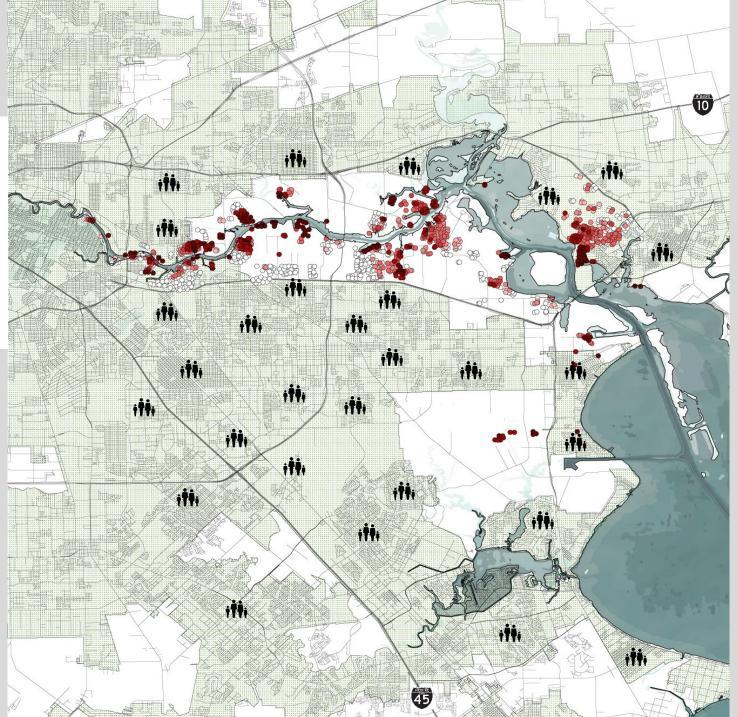
HITH BAYFRONT COMMUNITY & WORKFORCE HOUSING

EXAMPLE ASSESSMENT OF TANK FLOTATION FAILURE PROBABILITY:

0.00 - 0.01
0.02 - 0.05
0.06 - 0.10
0.11 - 0.20

0.21 - 0.25
 0.26 - 0.50
 0.51 - 1.00
 urban areas









Elements of the Galveston Bay Park Plan

- Houston-Galveston industrial complex & West-side Protection to 25 Feet
- 2 Texas City Levee Raised to 25 Feet
 - Backside Levee around Galveston
 - Elevated FM 3005 and Highway 87 for Evacuation
- 5 Sand Nourishment for Beach
- 6 Possible Extension of Galveston Levee to Pelican Island



• **Sponsors** – SSPEED Center, Others?

- **Sponsors** SSPEED Center, Others?
- Cost \$3 Billion to \$6 Billion

- **Sponsors** SSPEED Center, Others?
- **Cost** \$3 Billion to \$6 Billion
- Timing 2025-2027

- **Sponsors** SSPEED Center, Others?
- **Cost** \$3 Billion to \$6 Billion
- Timing 2025-2027
- Funding Potentially multiple sources Corps, GLO, Port, Harris County, TxDOT, Private Sector
- Multiple Uses Flood Protection, Navigation, Recreation, Environmental Enhancement

- **Sponsors** SSPEED Center, Others?
- **Cost** \$3 Billion to \$6 Billion
- Timing 2025-2027
- Funding Potentially multiple sources Corps, GLO, Port, Harris County, TxDOT, Private Sector
- Multiple Uses Flood Protection, Navigation, Recreation, Environmental Enhancement
- Environmental one announced opponent, minimal impact upon bay circulation and salinity, potential negative impact/benefits to oyster fishery, marine mammal issues

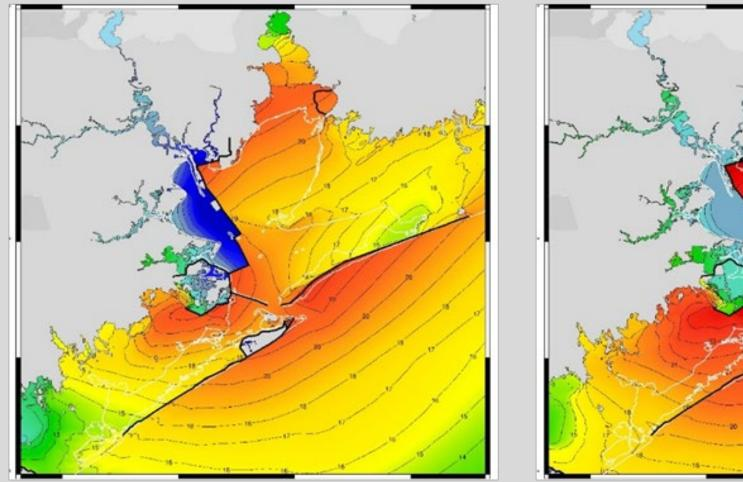
- **Sponsors** SSPEED Center, Others?
- **Cost** \$3 Billion to \$6 Billion
- Timing 2025-2027
- Funding Potentially multiple sources Corps, GLO, Port, Harris County, TxDOT, Private Sector
- Multiple Uses Flood Protection, Navigation, Recreation, Environmental Enhancement
- Environmental one announced opponent, minimal impact upon bay circulation and salinity, potential negative impact/benefits to oyster fishery, marine mammal issues
- Level of Protection 17 feet at City of Galveston, 25 feet at west side shoreline and Houston Ship Channel, exceeds current 100 year level of protection on west side by 10 feet

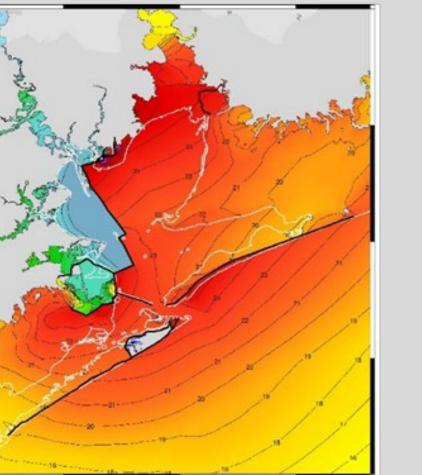


WHY GALVESTON BAY PARK? Year Round Benefits Navigation – Recreation – Protection – Ecology

FEMA 36 250-yr Storm (According to Pier 21 Data)

FEMA 36 + Relative SLR in 2085





ft 30

- 28

- 26

24

22

- 20

- 18

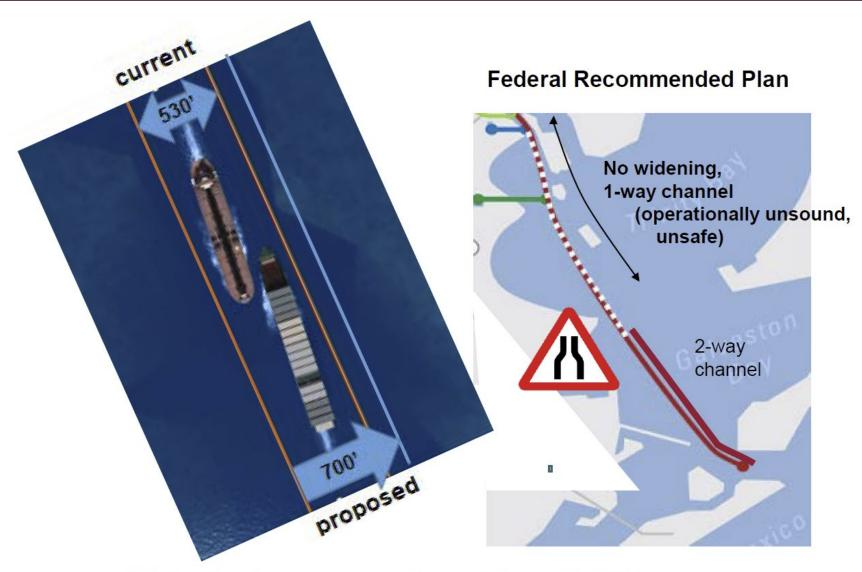
- 16

- 14

12

10



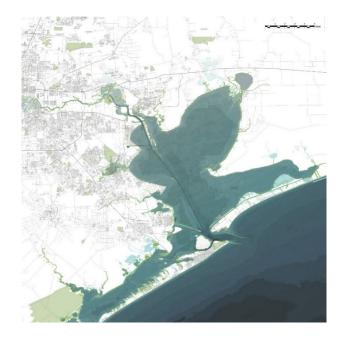


Widening is necessary for safety and efficiency





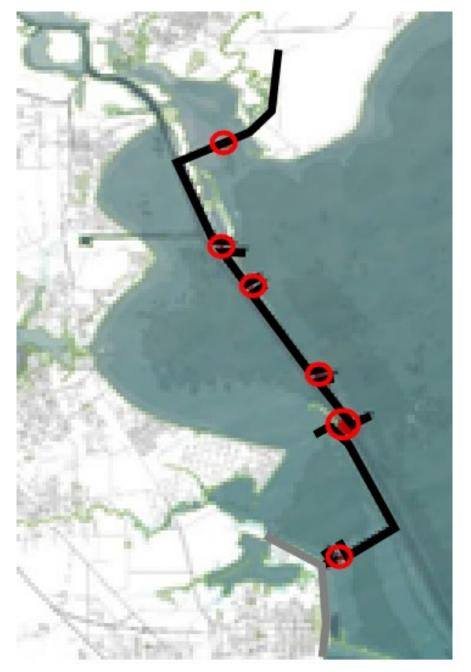














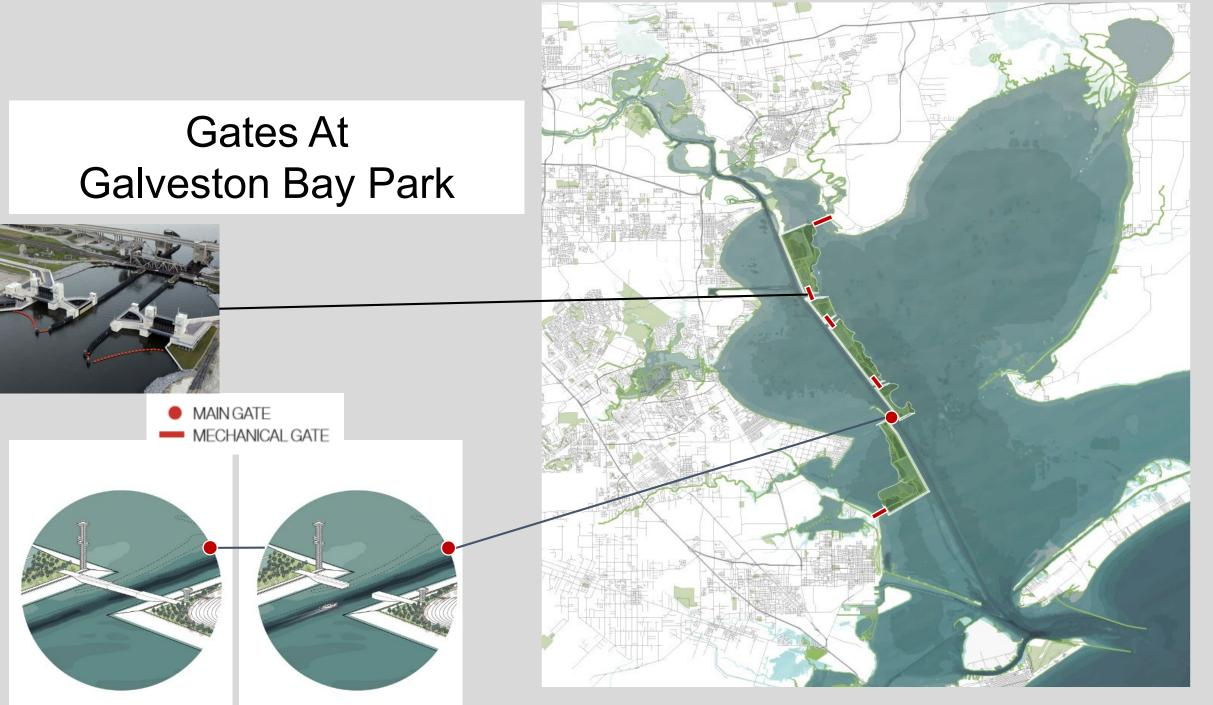


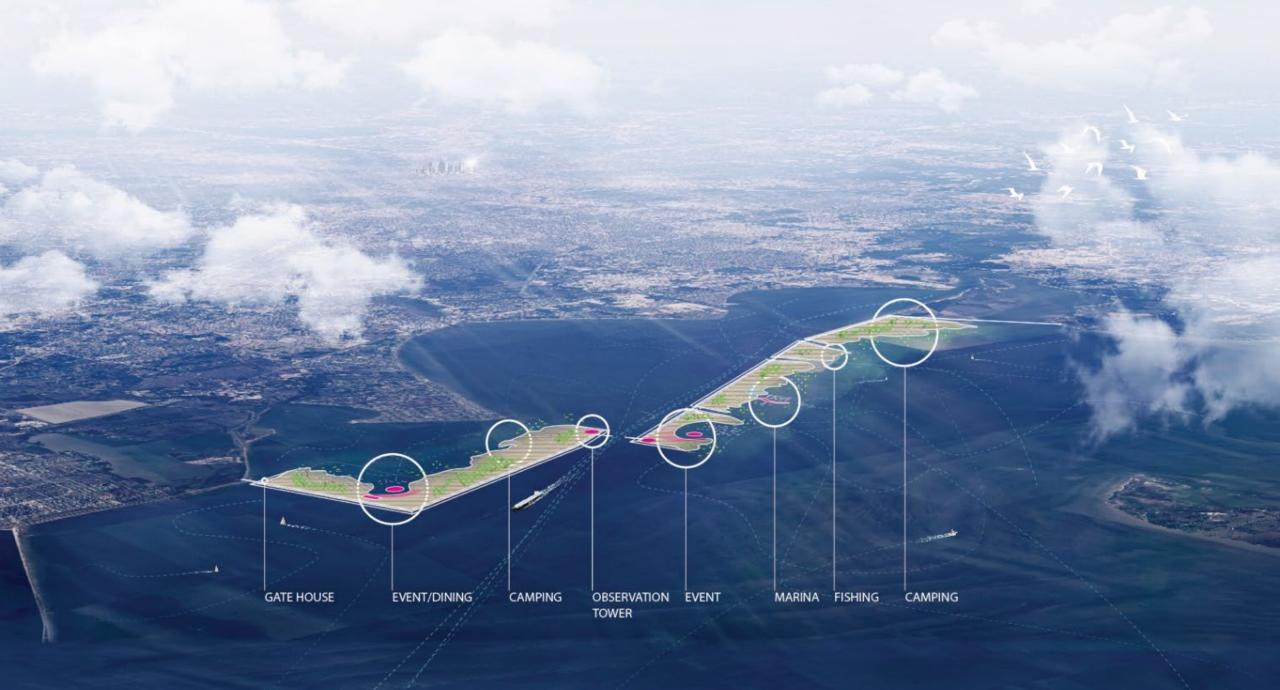
Storm surge barrier in Delft, Netherlands

Seabrook Gate, New Orleans, LA

TECHNOLOGY

LEVERAGE EXISTING TECHNOLOGIES







Visualization of the type of park space that will exist on Galveston Bay Park

GALVESTON BAY PARK BELONGS TO THE PEOPLE

Shared Cost Opportunities

- Highway Funds Raising FM 3005 & SH 87
- Houston Ship Channel Maintenance Funds
- Potential Channel Widening
- Potential Land Leases for Recreational Use



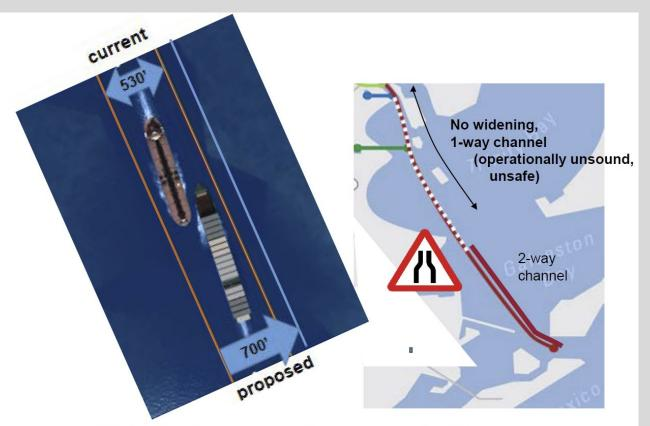
Oyster Reef Mitigation/ Expansion

 CURRENT OYSTER REEFS
 HISTORIC OYSTER REEFS
 PRIORITY PROTECTION HABITATS



Alternative Procedural Scenarios to Construct Galveston Bay Park Plan


- Prepare Feasibility Study Under Section 1043(a)(1) of WRRDA 2014 for Joint Hurricane Damage Abatement and Navigation Improvement Work
 - Not sure if provision has been utilized previously
 - Would involve multiple parties



Widening is necessary for safety and efficiency

Alternative Procedural Scenarios to Construct Galveston Bay Park Plan

 Submit Separate Section 10 and Section 404 Permit Application along with necessary environmental clearance documents



MUST form large, working partnership


- MUST form large, working partnership
- SSPEED Center reaches out to Harris County, City of Houston, Port of Houston, General Land Office, Corps of Engineers and Texas Parks and Wildlife at the least

- MUST form large, working partnership
- SSPEED Center reaches out to Harris County, City of Houston, Port of Houston, General Land Office, Corps of Engineers and Texas Parks and Wildlife at the least
- Reach out to Galveston County, Chambers County, City of Galveston, Galveston and Harris County Bayshore Communities and Bay Area Houston Economic Partnership

- MUST form large, working partnership
- SSPEED Center reaches out to Harris County, City of Houston, Port of Houston, General Land Office, Corps of Engineers and Texas Parks and Wildlife at the least
- Reach out to Galveston County, Chambers County, City of Galveston, Galveston Bayshore Communities and Bay Area Houston Economic Partnership
- Hope for support from disenchanted coastal residents offering a real alternative

- MUST form large, working partnership
- SSPEED Center reaches out to Harris County, City of Houston, Port of Houston, General Land Office, Corps of Engineers and Texas Parks and Wildlife at the least
- Reach out to Galveston County, Chambers County, City of Galveston, Galveston Bayshore Communities and Bay Area Houston Economic Partnership
- Hope for support from disenchanted coastal residents offering a real alternative
- Reach out to the Galveston Bay Foundation, Houston Audubon Society, the Bolivar Residents, the Houston Yacht Club, the Texas Corinthian Yacht Club, Sierra Club and Bayou City Waterkeeper

- MUST form large, working partnership
- SSPEED Center reaches out to Harris County, City of Houston, Port of Houston, General Land Office, Corps of Engineers and Texas Parks and Wildlife at the least
- Reach out to Galveston County, Chambers County, City of Galveston, Galveston Bayshore Communities and Bay Area Houston Economic Partnership
- Hope for support from disenchanted coastal residents offering a real alternative
- Reach out to the Galveston Bay Foundation, Houston Audubon Society, the Bolivar Residents, the Houston Yacht Club, the Texas Corinthian Yacht Club, Sierra Club and Bayou City Waterkeeper
- Endorsed By Bayou City Initiative citizens group



Galveston Bay Park

