You may use the information and images contained in this document for non-commercial, personal, or educational purposes only, provided that you (1) do not modify such information and (2) include proper citation. If material is used for other purposes, you must obtain written permission from the author(s) to use the copyrighted material prior to its use.

East Texas Aquatic Turtle Surveys: Western Chicken Turtles & Alligator Snapping Turtles



Conservation Need

- Petitions for listing as part of the Endangered Species Act¹
- Significant 90-day findings for both species²
 - Factor A: habitat alteration WCT and AST
 - Factor B: overutilization WCT and AST
 - Factor C: disease or predation AST
 - Factor D: inadequate regulatory mechanisms WCT and AST
 - Factor E: natural and man-made factors WCT
- Pending Species Status Assessment (SSA)
 - WCT = 2024 or sooner
 - AST = 2021

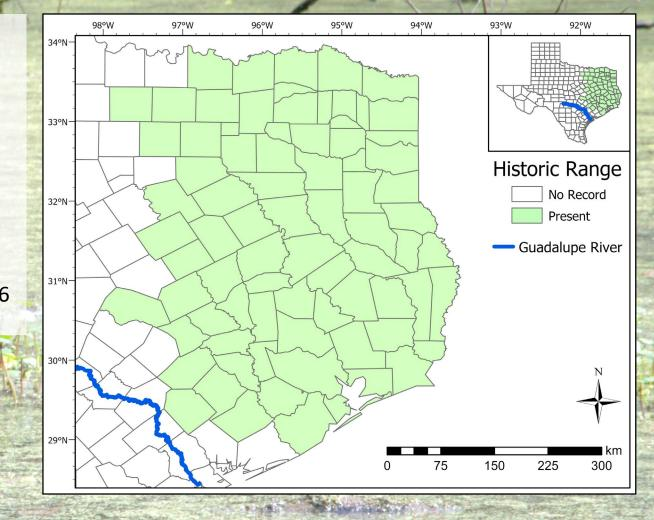






Western Chicken Turtles in Texas

- Historic range extends through east Texas to north of the Guadalupe river basin³
- Typically found in ephemeral or depressional freshwater wetlands⁴
- Shorter life span and smaller population size may increase perception of rarity⁵
- Exhibit discrete seasonal activity patterns⁶



⁶McKnight et al., 2015

³Dixon, 2013; USFWS, 2016

⁴Buhlmann et al., 2008; Ryberg et al., 2017

⁵Dinkelacker and Hilzinger, 2014

Western Chicken Turtle Identification

Western Chicken Turtle (Deirochelys reticularia miaria) Identification Sheet

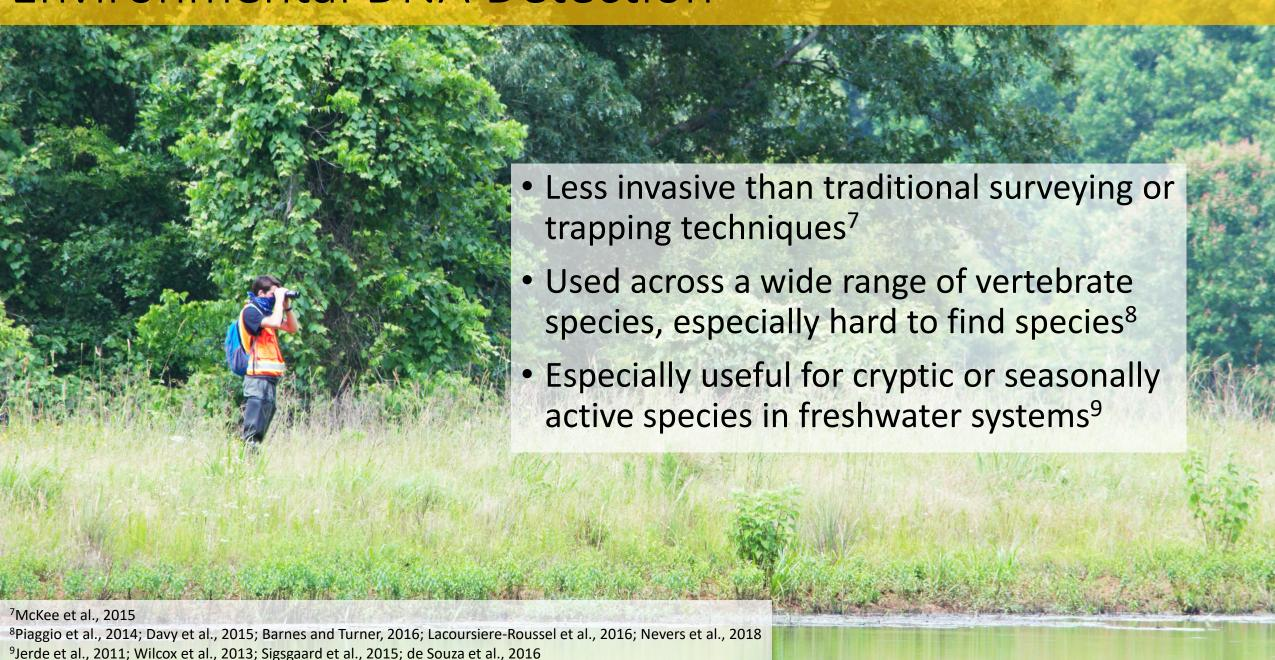






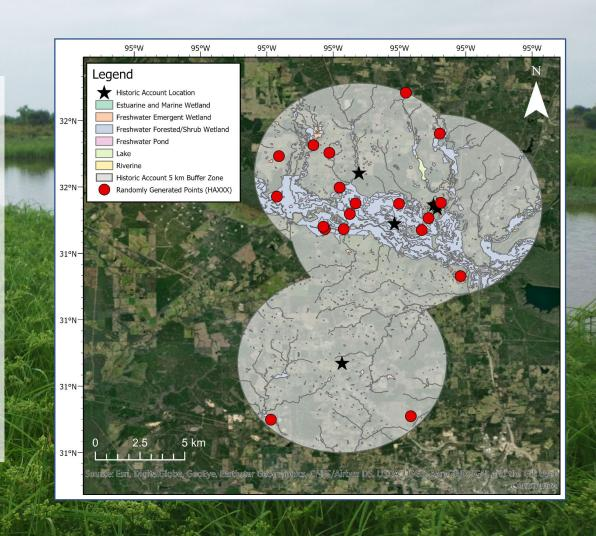
- Long neck with horizontal yellow stripes
- No "red ears" or other vertical yellow marks or crescents present in sliders, cooters, or map turtles
- The rim of the carapace (top of the shell) is yellow
- The rear of the thigh has alternating black and yellow bars, also may be described as "stripy pants"
- The bridge that connects the carapace with the plastron (bottom of the shell) has a dark horizontal strip
- The forearms have a wide yellow patch that runs the length of the limb from the shoulder to the feet
- The plastron is usually unmarked and varies from yellow to orange

Environmental DNA Detection

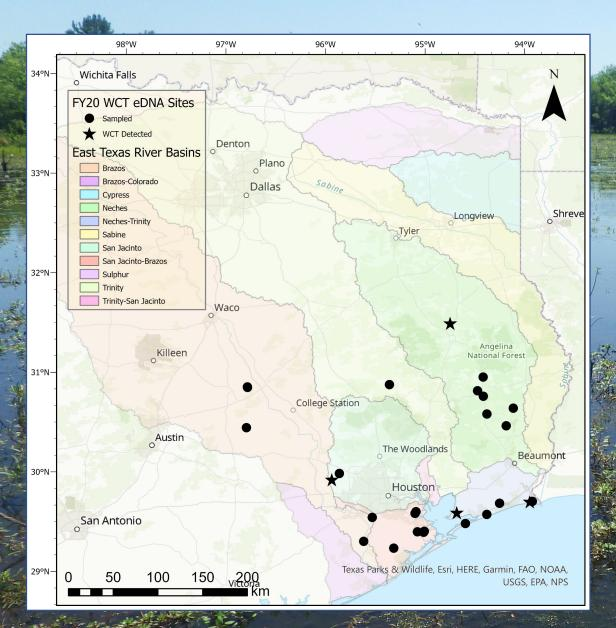


WCT Environmental DNA Study Design

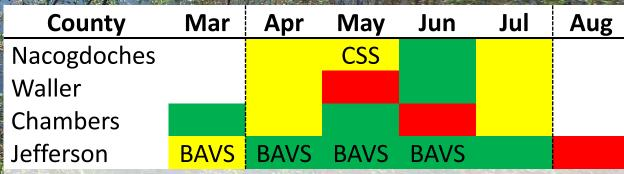
- Goal: sample 87 sites throughout the western chicken turtle historic range
- Randomized Site Design:
 - Counties associated with historic accounts
 - Counties without historic accounts
 - Variety of wetland types from NWI¹⁰
- Combination of sample types:
 - Ambient water
 - Resuspended sediment
 - Soil



2020 WCT eDNA Sampling

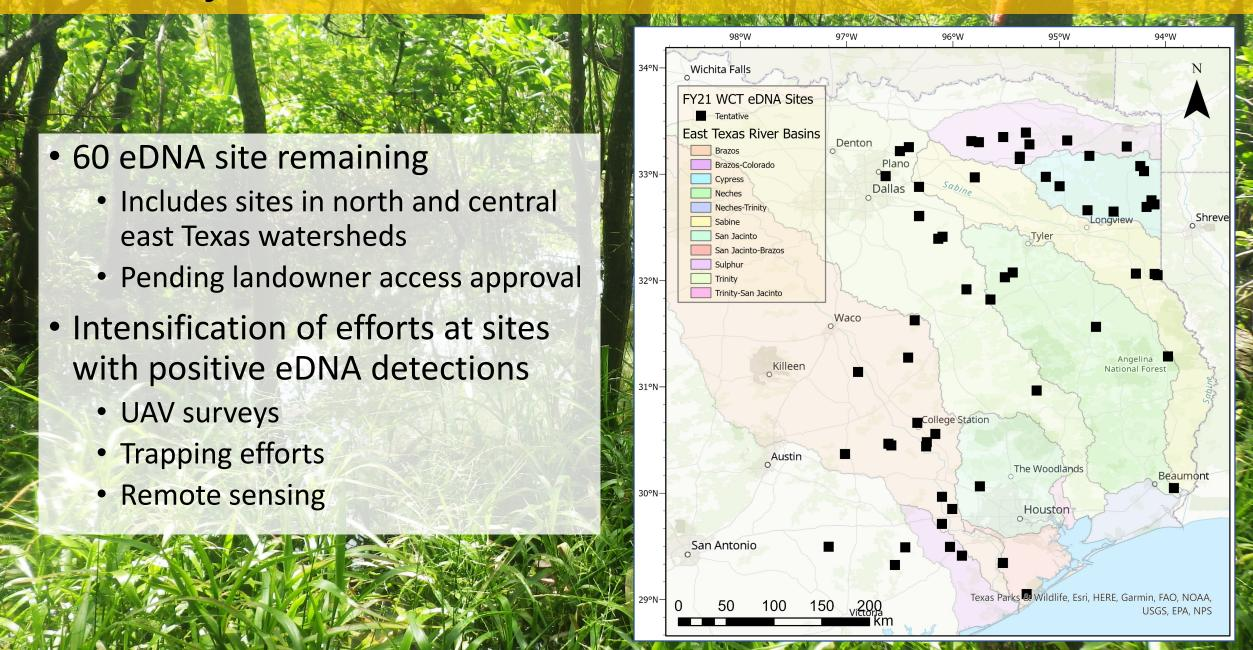


- 27 sites sampled
 - Restricted to southeast Texas due to COVID-19
- eDNA detections at 4 sites (15%)
- 9 observations through visual surveys

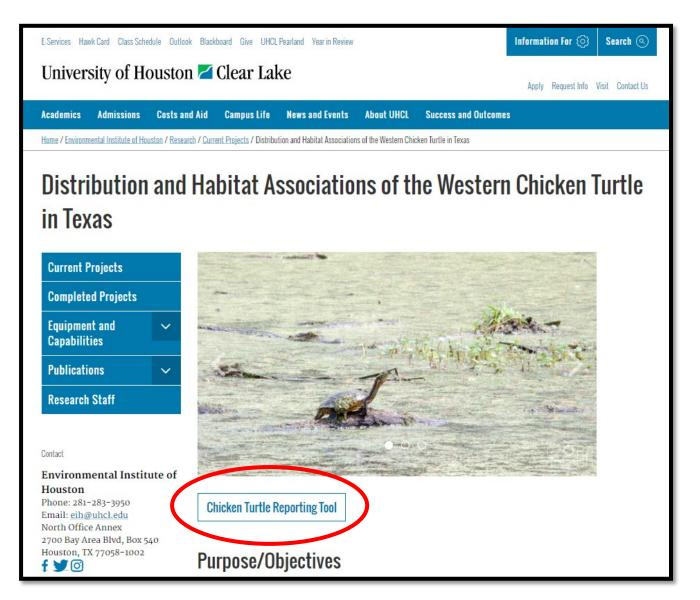


BAVS = Binocular Assisted Visual Surveys; CSS = Canid Scent Surveys

WCT Project Future Directions



WCT Online Reporting Tool



Access the Reporting Tool Here:

https://arcg.is/11yWyn

Or scan for mobile access now:



https://www.uhcl.edu/environmental-institute/research/current-projects/western-chicken-turtle

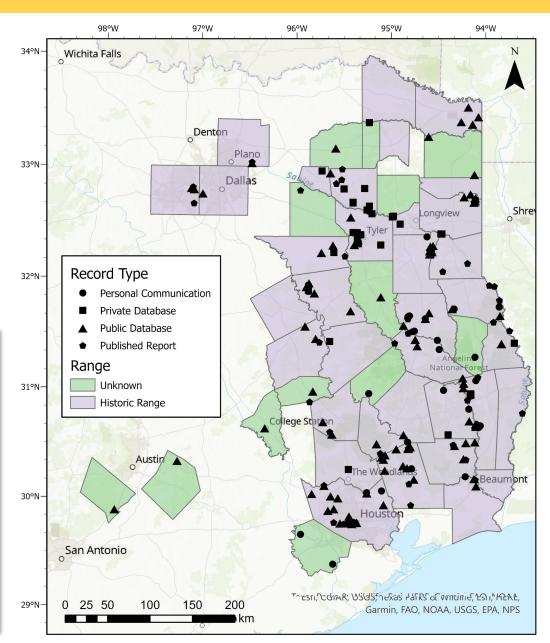
Alligator Snapping Turtles in Texas

- Historic range extends throughout east Texas river basins¹¹
- Typically found in deep, slow moving freshwater associated with rivers¹²
- Rarely bask, generally nocturnal, spend most of the time submerged¹³
- Threatened species status in Texas¹⁴



¹¹Dixon, 2013; Hibbitts and Hibbitts, 2016; TexasTurtles.org, 2021 ¹²Ernst and Lovich, 2009; Hibbitts and Hibbitts, 2016

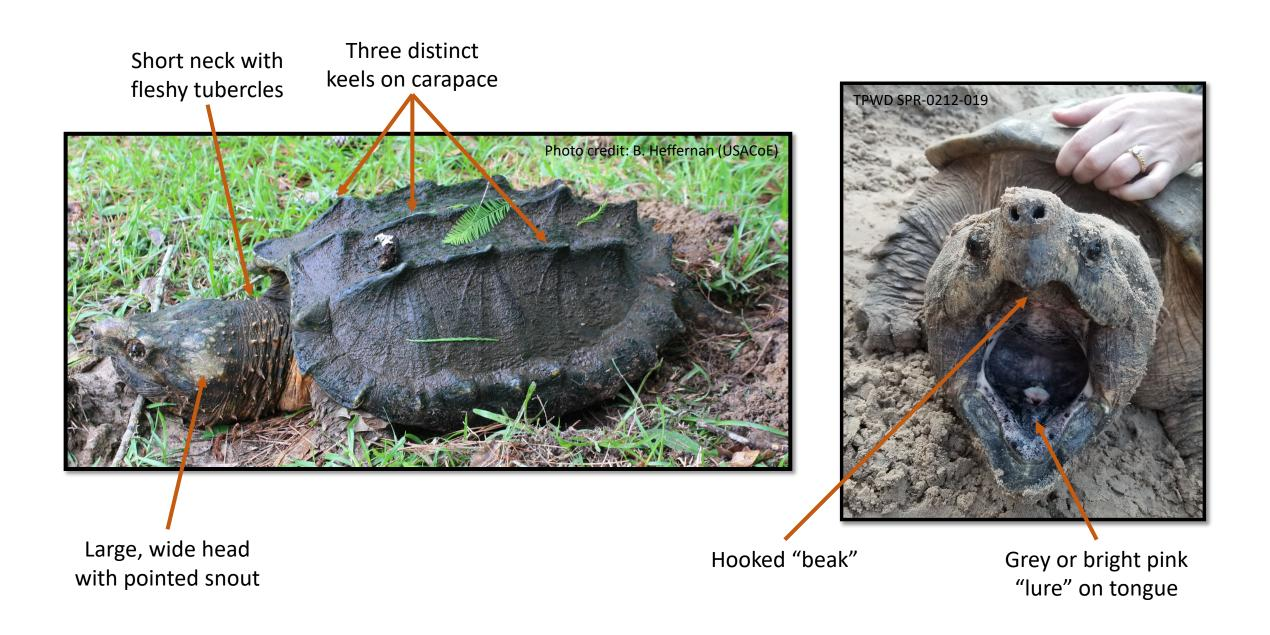




¹³Hibbitts and Hibbitts, 2016

¹⁴Texas Register, 1987

Alligator Snapping Turtles Identification



Baseline Assessment of Alligator Snapping Turtles

- 3-year state-wide assessment (2021-2023)
- Primary objectives:
 - Abundance and demographics
 - Population genetic structure in Texas
 - Training for future long-term surveys
 - Produce web-based viewer for future research





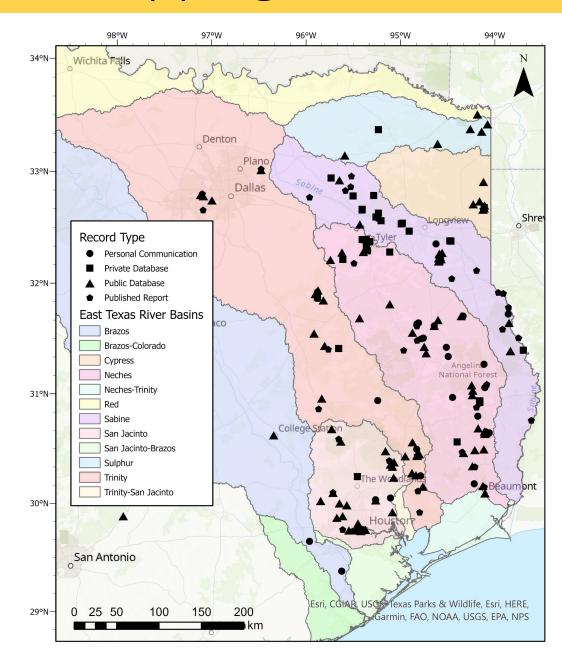


Baseline Assessment of Alligator Snapping Turtles

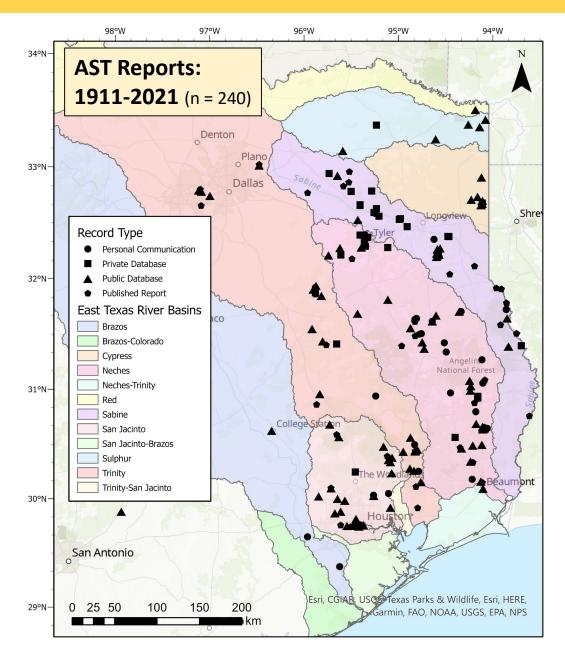
- Overall goal: fill the knowledge gap
- Collaborative effort
 - Suggestions for sampling locations
 - Developing matrix for site selection

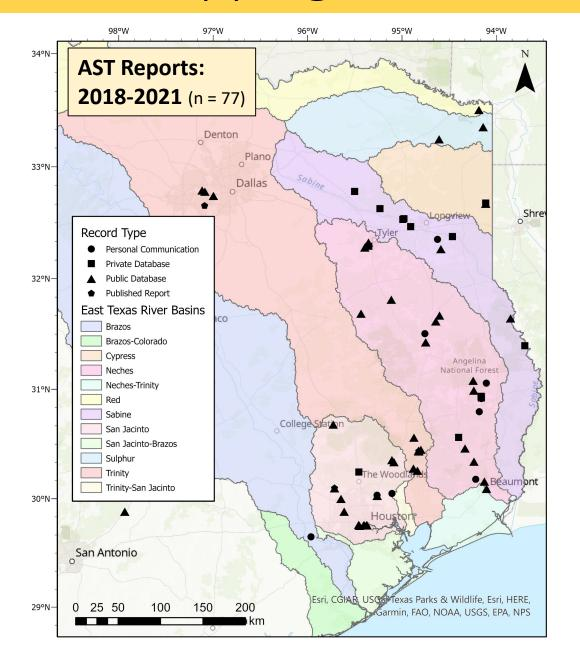
Table 1 Ongoing *Macrochelys temminckii* studies, surveys, and outreach in Texas.

Agency	Survey Area	Brief Project Description
Angelina-Neches River Authority	Angelina-Neches river basin	Raising awareness about status of M.
		temminckii for stakeholders
Lower Neches Valley Authority	Lower Neches river basin	Development of mapping tool for M.
		temminckii and others in partnership with
		TPWD and research institutions
Paschal High School (in conjunction	Trinity River and Artesian Lakes	General turtle population survey with
with Texas Turtles)	(Liberty county)	documented M. temminckii capture
Sabine River Authority	Sabine River Basin	Raising awareness about status of M.
		temminckii for stakeholders
Stephen F. Austin University	Sites from Rudolph et al. (2002)	Re-evaluation of population structure &
		habitat use; eDNA detection; heavy metal
		bioaccumulation
Texas A&M University – Commerce	Red River basin (Bowie county)	M. temminckii population survey in Bowie
	and Sulphur River	county; general turtle survey with
		potential for M. temminckii capture in
		Sulphur River
Texas Parks & Wildlife	Statewide	Citizen-science based snapping turtle
		reporting hotline
Turtle Survival Alliance (TSA)	Rangewide (including Texas)	Nationwide population genetic assessment
TSA - North American Freshwater	Buffalo Bayou (Harris county)	Population structure & habitat use;
Turtle Research Group		radiotelemetry
West Texas A&M University	Primarily Gus Engeling WMA	Assemblage study for multiple species;
		mostly driven by field course work



Baseline Assessment of Alligator Snapping Turtles





2021 AST Project Plans

- Reconnaissance and finalization of site list
- Sample each site once per season
 - Spring = February-May
 - Summer = June-September
 - Fall/Winter = October-January
- Trapping surveys at primary and secondary sites
 - Resampling primary sites in 2022
 - New list of secondary sites planned for 2022

• Tentative plan for first round of training in late

2021 or early 2022





Thank You

Mandi Gordon

Gordon@uhcl.edu; 281-283-3794





Research partners:

25+ private landowners





























Research funded by:





