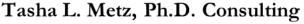
You may use the information and images contained in this document for non-commercial, personal, or educational purposes only, provided that you (1) do not modify such information and (2) include proper citation. If material is used for other purposes, you must obtain written permission from the author(s) to use the copyrighted material prior to its use.

Movements of Juvenile Green Turtles (Chelonia mydas) in Nearshore Waters of the Northwestern Gulf of Mexico

Tasha L. Metz^{1,2}, Mandi L. Gordon^{3,} Marc Mokrech^{3,} and George Guillen³

¹Department of Marine Biology, Texas A&M University at Galveston (formerly) ²Tasha L. Metz, PhD, Consulting, Galveston, Texas ³Environmental Institute of Houston, University of Houston - Clear Lake







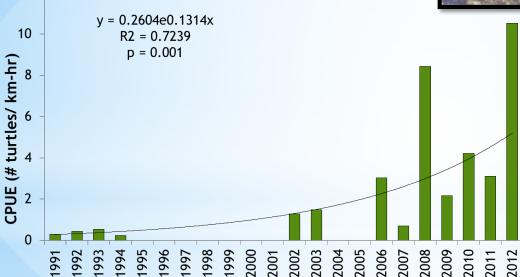


GREEN TURTLES IN TEXAS

Green turtles utilize Texas waters primarily as juvenile foraging habitat

12





Exponential increase in green turtle CPUE (turtles/km-hr) from entanglement netting surveys since 1990 (Metz & Landry, 2013)

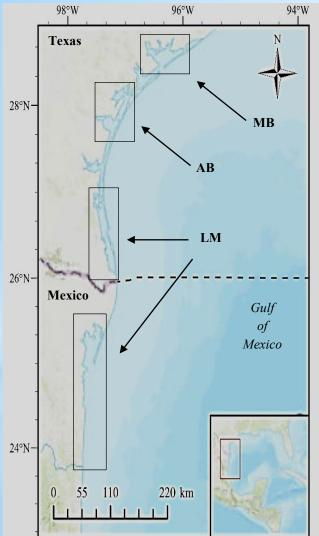
Increasing number of greens stranding in TX during cold stunning events (Shaver et al. 2017); Overwintering

STUDY OBJECTIVES

- Track movements of juvenile green turtles in Texas waters
- Utilize Hierarchical Switching State-Space Model (hSSM) to determine track behavioral status - Resident vs. Migratory
- Utilize Kernel Density Estimation (KDE) to determine core use (50%) and home range (95%) areas
- Perform Space-Time Hot Spot Analyses to identify trends in habitat use
- Examine influence of biotic and abiotic factors on habitat use

MATERIALS AND METHODS

Study Areas





Entanglement Nets: 91.4 m long; 2.9-3.6 m deep 17.8 cm bar mesh 2-4 nets deployed





Net check every 20 minutes



Seney and Landry (2008)

MATERIALS AND METHODS

- Track data filtered and processed similarly to Seney and Landry (2011) in STAT (Coyne & Godley, 2005)
- Hierarchical Switching State-Space Model (hSSM)
 - Applied methods described by Dawson et al. 2017 and Jonsen 2017
 - RStudio package 'bsam'
- KDE Core Area and Home range
 - Excluded hSSM b values < 1.6 (Dawson et al. 2017)</p>
 - Utilized KDE tool in ArcGIS 10.3 in conjunction with 'ks' library in Rstudio
- Space-Time Hot Spot Analyses of habitat use
 - Getis-Ord (Gi*) statistic returned for each feature is a z-score (Getis and Ord,1992); the larger the z-score, the more intense the clustering of high values (e.g. "hot-spots")
 - Mann-Kendall trend test is performed on every location with data as an independent bin time-series test

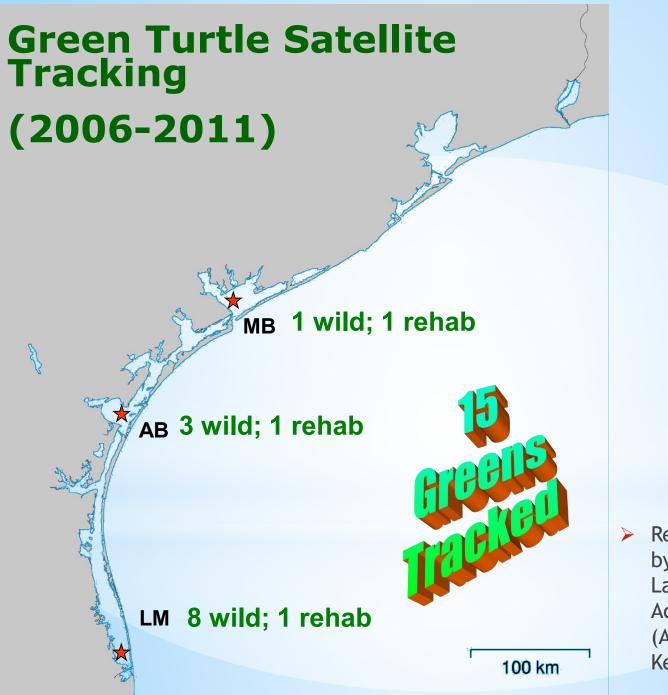
MATERIALS AND METHODS

Influence of biotic and abiotic factors on habitat use:

- Seagrass data (Texas Only)
- NOAA Marine Cadastral Dataset (https://marinecadastre.gov/data/)
- Overlapped seagrass habitat with 50% and 95% KDE contours

Water Temperature - Laguna Madre Only

- PTT-derived temperature data paired with raw track latitude (Argos) to determine temperature exposure during track
- National Buoy Data Center (NBDC) data paired with hSSMderived latitude; Non-linear regression to determine temperature at which turtles initiated migration

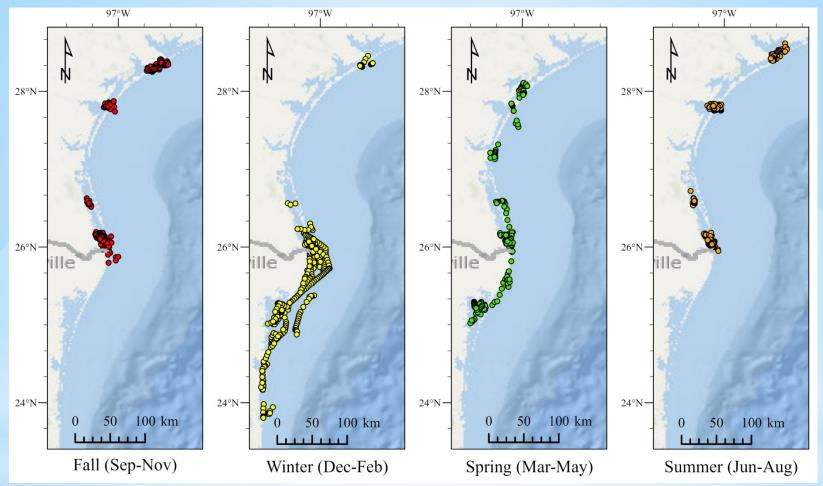


Rehab turtles provided by: NMFS Galveston Lab/Moody Gardens Aquarium; Animal (Amos) Rehabilitation Keep; Sea Turtle, Inc.

RESULTS - TRACK STATS

Turtle Name	SCL (cm)	Study Area	Release Date	Daysat Large	# Accepted Locations (N)	Mean Depth (m)
Sprout*	48.1	MB	8/1/2006	147	90	-2.424 ± 0.454
Billy	61.3	MB	6/15/2007	56	127	-1.676 ± 0.136
Heddy*	48.2	AB	7/24/2006	73	36	-2.407 ± 0.843
Stickney	43.5	AB	8/7/2006	141	91	-2.031 ± 0.374
Stretch	45.4	AB	5/21/2007	75	34	-4.981 ± 1.473
Jeffy	57.5	LM	7/27/2007	43	37	-2.074 ± 0.489
Coastie	68.6	LM	6/20/2006	41	127	-1.872 ± 0.522
Ralphie	55.0	LM	5/17/2007	128	117	-4.612 ± 0.833
Katie	43.4	LM	6/26/2007	43	58	-1.492 ± 0.204
Andy T	52.5	LM	8/13/2009	16	42	-1.699 ± 0.221
Sea Aggie	47.1	LM	8/3/2006	207	82	-5.220 ± 1.241
Poopsie	40.0	LM	8/3/2006	343	165	-28.309 ± 15.261
Laguna	69.2	LM	8/10/2009	263	514	-2.203 ± 0.126
Whitley	52.5	LM	11/8/2009	193	169	-3.739 ± 0.619
Papi*	64.8	LM	10/2/2010	181	320	-7.372 ± 0.642
Overall Mean * = Rehabilitated	53.1 ± 2.4			136. ± 27.6	133.9 ± 33.2	-5.5 ± 1.3

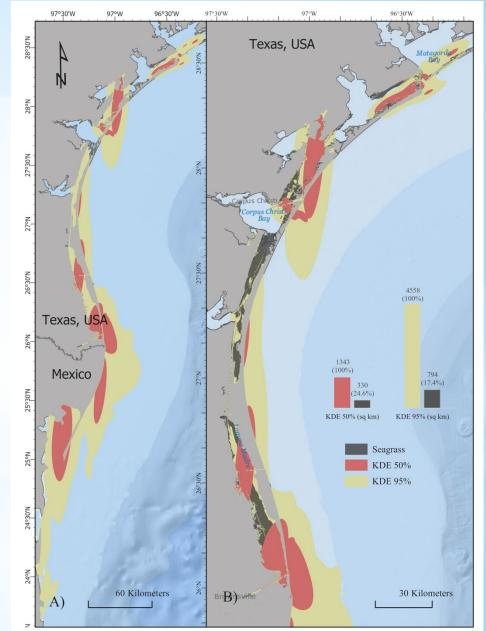
RESULTS - hSSM



- Fall (red) and summer (orange) locations were restricted to inland waters within Texas bays and estuaries.
- Winter (yellow) locations showed longest migrations in to the Laguna Madre in Mexico.

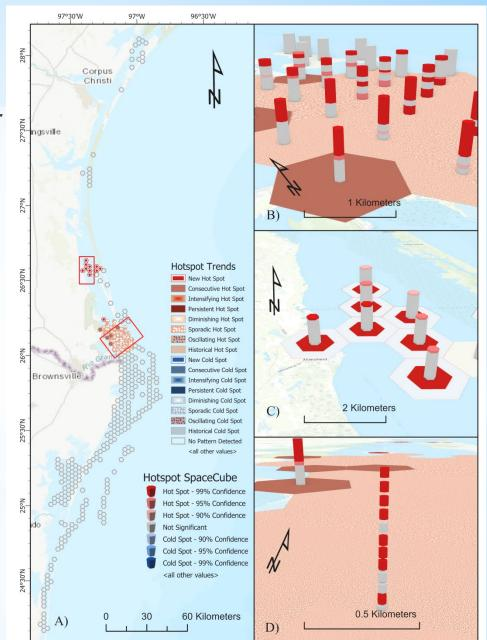
RESULTS - KDE & SEAGRASS OVERLAP

- No difference between seasons for core area
- Winter home range sig. larger than summer
- TX core area = 1345 km²; ~25% seagrass cover
- TX home range = 4558 km²; ~17% seagrass cover
- Of available seagrass
 habitat in Texas, 88% within summer home range



RESULTS - SPACE-TIME HOT SPOT

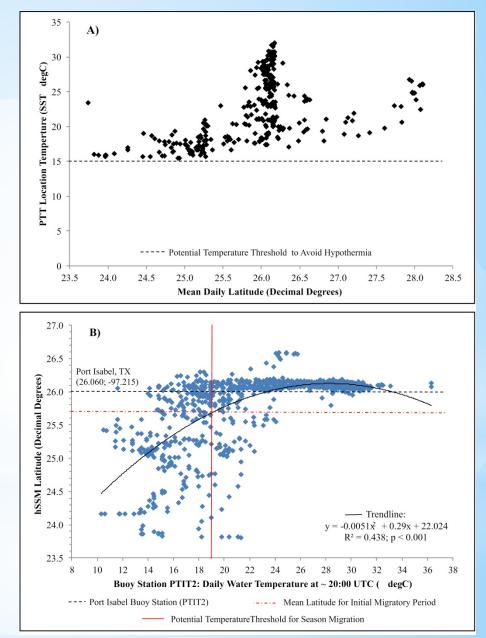
- Consecutive and Sporadic Hot Spot trends detected in the lower reaches of LM near Port Isabel
- New Hot-Spot trend detected in the upper reaches of LM near Port Mansfield
- Hotspots in Mexican Laguna in earlier months (Jan-Mar),
- Hotspots in Matagorda/Aransas Bays later in the year (Apr-Dec).



RESULTS - TEMPERATURE

All migratory turtles remained within waters > 15°C regardless of latitude

Non-linear relationship in which turtles initiated migration to lower latitudes as water temperatures declined below ~19°C in LM



SUMMARY & CONCLUSIONS

- Strong fidelity to Texas sea grass beds, especially in Fall and Summer
- Utilizing majority of available seagrass habitat throughout the Texas coast
- Laguna Madre represents area of highest activity, especially later in year, according space-time hotspot analysis
- Although cold stunning events suggest a high degree of overwintering in Texas, green turtles are capable of seasonal migration
 - > Migration south to Mexico in Dec.-Jan. and return to Texas Mar.-Apr.
 - Migration initiated at temperatures between 15°C-19°C

ACKOWLEDGEMENTS

- Funding: Texas Sea Grant Program, Sea Turtle Restoration Project (STRP), and Texas Parks and Wildlife Department (TPWD) Kills and Spills Team (KAST) Restitution fund
- Research Authorized under NMFS Permit Numbers 1526, 1526-02 and 15606 and TPWD Scientific Permit Number SPR-0590-094

> Many thanks to:

- > Dr. Andre M. Landry, Jr.
- TAMUG MARB Dept. & Research Office
- STFERL Turtle Crew
- Coast Guard Station South Padre Island
- Sea Turtle, Inc. Jeff George & Staff
- Animal Rehabilitation Keep (ARK) Tony Amos & Staff
- NOAA Sea Turtle Facility Galveston Ben Higgins & Staff
- Moody Gardens Aquarium Greg Whitaker & Roy Drinnen
- Carole Allen (HEART-STRP)
- US Army Corps of Engineers

QUESTIONS

Metz, T., Gordon, M., Mokrech, M., Guillen, G. In Review.
 Movements of Juvenile Green Turtles (*Chelonia mydas*) in Nearshore Waters of the Northwestern Gulf of Mexico. Frontiers in Marine Science: Advances in Understanding Sea Turtle Use of the Gulf of Mexico.

Copy of this presentation will be posted at:

https://www.uhcl.edu/environmental-institute/research/publications/presentations



